










DFO Event # 2007-144 - Nigeria - Lower Niger and Benue Rivers - Rapid Response Inundation Map 3

MODIS flood inundation limit
October 11, 2007: 
September 25-27, 2007: 
September 14, 2007: 
September 12, 2007: 

GLIDE#'s: FL-2007-000123-NGA, FL-2007-000141-NGA

Maximum Observed Inundation
Limit 2001 - 2006: 
MODIS Cloud free area October 11, 2007: 

SRTM SWBD reference water: 
DCW Rivers:  Urban Areas: 

Universal Transverse Mercator
UTM Zone 33 North
WGS 84 - Graticule: 2 degrees
Shaded Relief from GTOPO data

Copyright 2007
Dartmouth Flood Observatory
Dartmouth College
Hanover, NH 03755 USA
Elaine K Anderson, G. R. Brakenridge

